

# North Park Region Presentation



- Planning Studies Team Introductions
- Current Projects
- Future Projects
  - ➤ Capital Planning Studies:
    - 1. Back Creek Park
    - 2. Back Creek Greenway
    - 3. Doby Creek and Doby Creek Tributary Greenways
  - ➤ Next CIP FY2024-2028
- Questions and Breakout Sessions

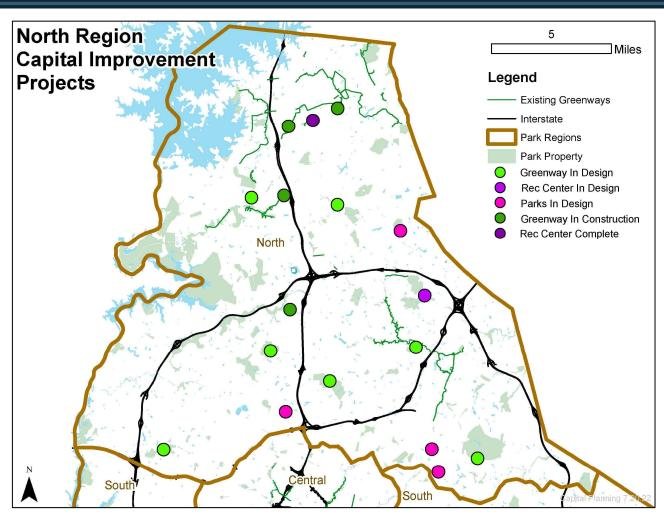
## Planning Studies Team:



- Capital Planning, Mecklenburg County Park and Recreation
  - ► Joyce Figueroa, Planner
  - ➤ Katie Daughtry, Planner
- Back Creek Park & Greenway Planning Studies
  - ➤ Dan Blackman, Stimmel
- Doby Creek Greenway Planning Study
  - >Andrew Hickling, McAdams

#### North Park Region: Current Projects





#### North Park Region: Current Projects



#### In Planning/Design:

- Eastfield Regional Park
- Devonshire Park
- Fred Alexander Park
- Viewmont Park
- Mallard Creek Recreation Center
- Irwin Creek Greenway
- Mallard Creek Greenway
- McIntyre Creek Greenway
- Paw Creek Greenway
- Reedy Creek Greenway
- South Prong Clarke Creek Greenway

#### In Construction / Completed:

- Caldwell Station Tributary Greenway
- Long Creek Greenway
- McDowell Creek Greenway
- Northern Regional Recreation Center
- Plum Creek Greenway Extension
- Torrence Creek Tributary #2
   Greenway

### **Planning Studies:**



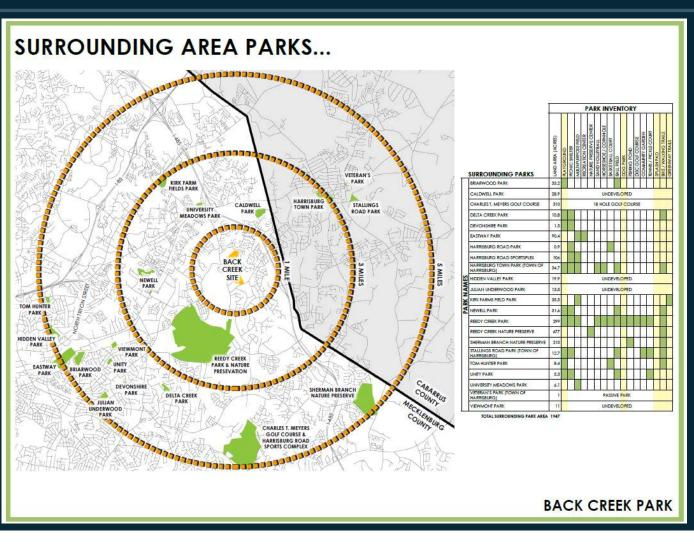
#### **DOES:**

- Help inform alignment and constructability of a future trail or park for planning purposes.
- Analyze existing site conditions
- Identify areas of opportunity & areas with constraints
- Identify potential land needs
- Welcome public input on potential park amenities and area needs
- Compare potential elements to the existing facilities in the area
- Objectively assess the practicality of potential program elements
- Utilize responsible design and planning methods
- Help determine the project cost and value for future budgeting

#### **DOES NOT:**

- Include funding for design or construction
- Guaranty it will receive Capital Improvement Funding in the foreseeable future.





- ➤ No existing parks within 1 mile of project
- ➤ MOST provided activities within 5 miles:
  - Picnic Areas
  - Playgrounds
  - Multi-Purpose & Baseball / Sofball Fields
  - Bike & Walking Trails
- LEAST provided activities within 5 miles:
  - Splash Pad
  - Recreation Center / Nature Center
  - Dog Park
  - Greenway Trails
  - Disc Golf Course







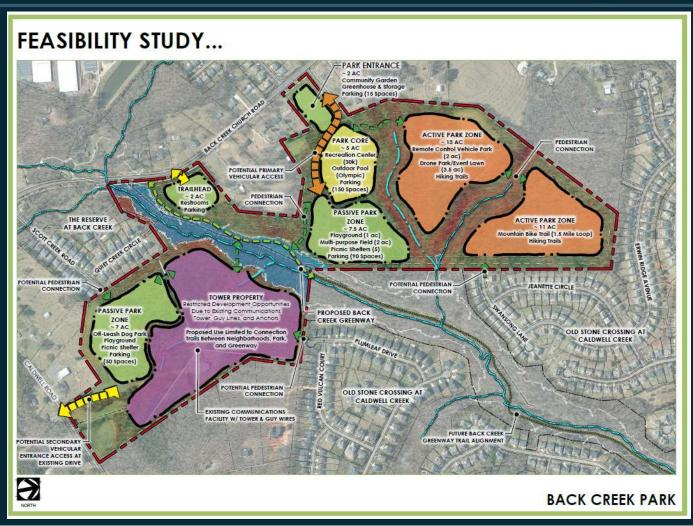




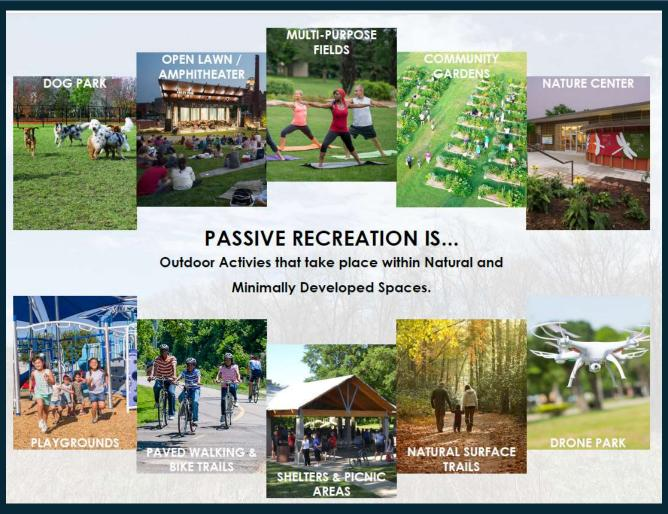
BACK CREEK PARK SITE ANALYSIS MAP









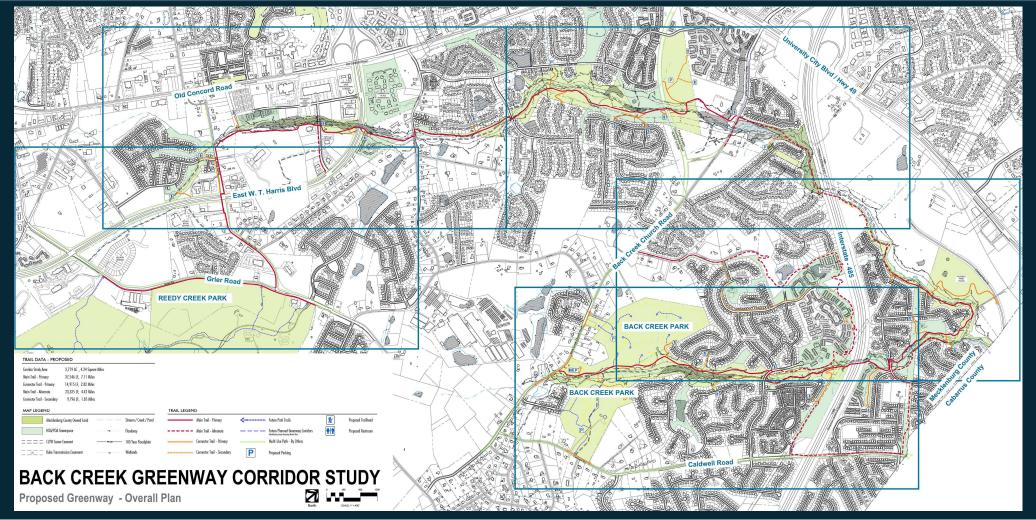






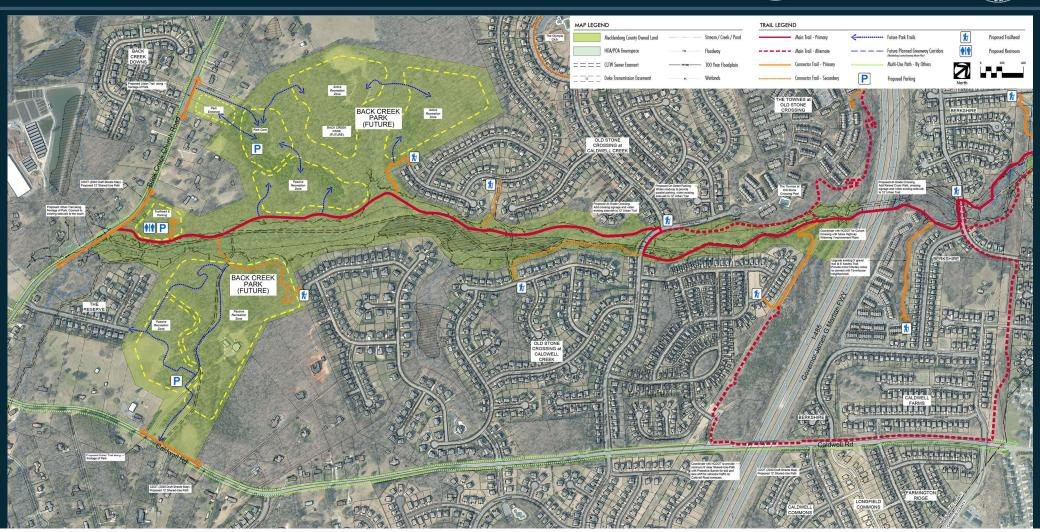
























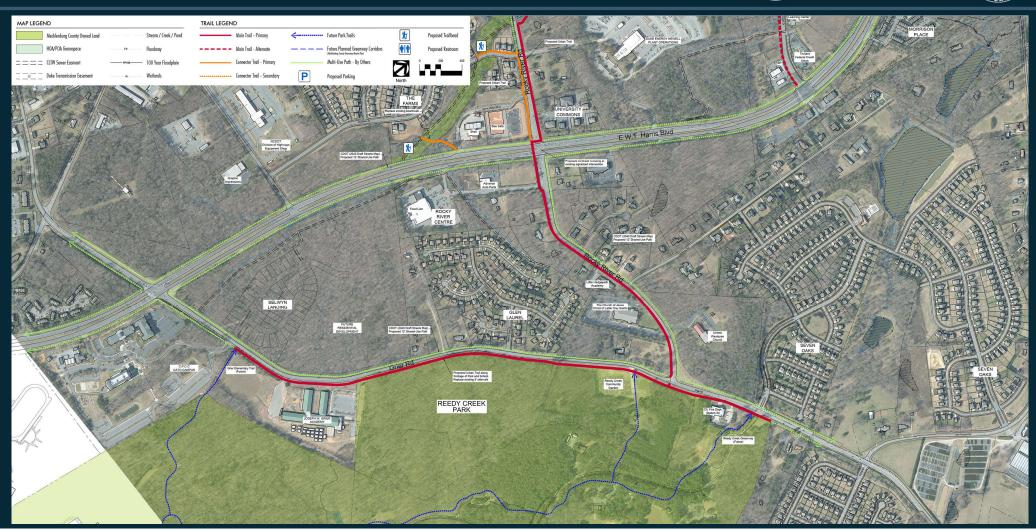






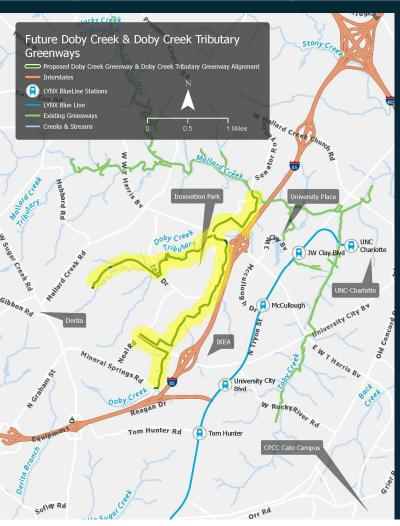






# Planning Study: Doby Creek Tributary Greenways

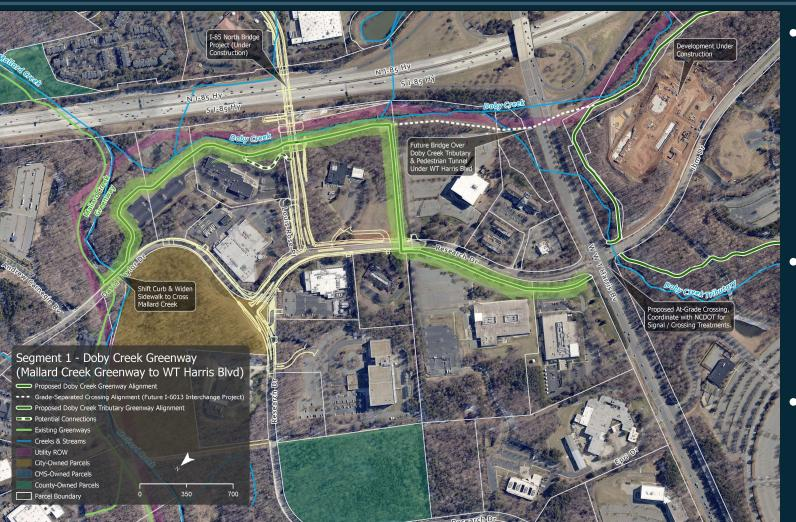




# Study Area: University Research Park / Innovation Park

- Doby Creek Greenway: ~3.8 miles from Mallard Creek to Mineral Springs Road
- Doby Creek Tributary Greenway: ~2.2 miles from WT Harris Blvd to Nevin Road
- Many development/re-development projects planned or under construction in the study area.





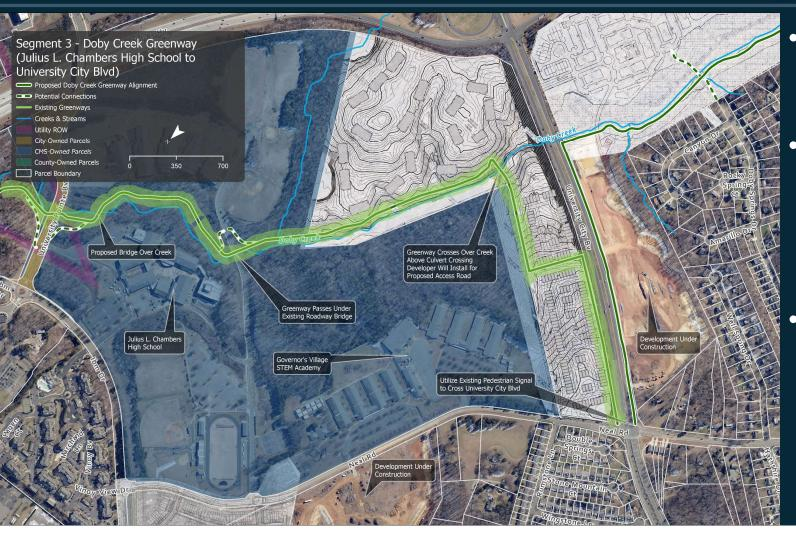
- Connect to the existing greenway network (Mallard Creek, Clarks Creek, Toby Creek, Barton Creek)
- Connect to City Bridge Project over I-85
- Install crosswalk + pedestrian signals at WT Harris Blvd intersection





- Utilize existing sewer easement
- Connect to IBM Dr, University Pointe Dr
- Pass below existing University Pointe Dr bridge





- Connect to school entrance drive
- Pass below existing school entrance drive bridge
- Utilize existing pedestrian signal to cross University City Blvd at Neal Rd intersection

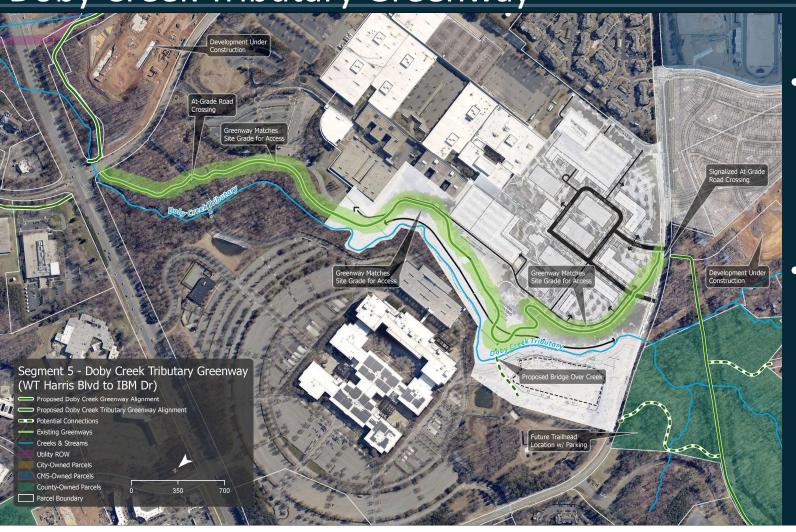




- Coordinate with multi-family developments
- Connect to Doby Springs Dr
- End at Mineral Springs Rd

#### Planning Study: Doby Creek Tributary Greenway





- Connect to Innovation Park Re-Development and Wells Fargo
- Install crosswalk + pedestrian signals at IBM Dr intersection

### Planning Study: Doby Creek Tributary Greenway





- Greenway follows existing railbed
- Connect to
   Clooney Ln and to
   Future Trailhead
   on IBM Dr
- End at Nevin Rd

# Next Steps?



- Public Input and the Planning Studies will help determine & inform:
  - Budget
  - Land Acquisition Needs
- To be considered for Future CIP Funding Programs
- For more information and to provide additional input:

Mecklenburg County Park & Recreation 2020 Master Plan

Visit MeckPlaybook.com for more information about the Master Plan.

- https://publicinput.com/DobyCreekGreenwayStudy
  - https://publicinput.com/BackCreekParkStudy
- https://publicinput.com/BackCreekGreenwayStudy

### FY2024-2028: Capital Improvement Plan







### **Questions and Breakout Sessions**





#### **Planning Studies:**

- Back Creek Park
- Back Creek Greenway
- Doby Creek andDoby Creek TributaryGreenways

Photo from Torrence Creek Greenway



# Contact:

**Katie Daughtry** 

Planner, Capital Planning

980-406-1504

katie.daughtry@mecklenburgcountync.gov

**Joyce Figueroa** 

Planner, Capital Planning

980-314-1055

Joyce.Figueroa@Mecklenburgcountync.gov