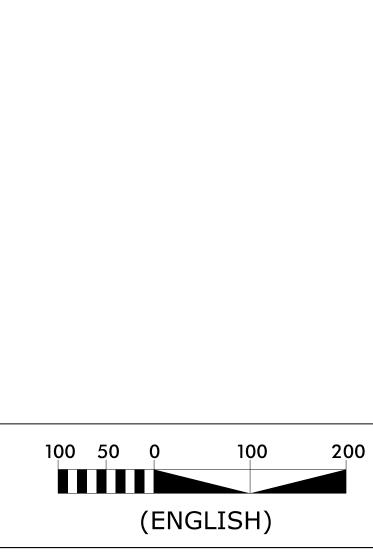


41 M





DO NOT USE FOR INCOMPLETE PLANS DO NOT USE FOR R/W ACQUISITION

IMPACTS AND DRIVEWAY TIES:

ON AND THEIR IMPACTS SHOWN ON THIS ED ON PRELIMINARY DESIGNS AND AL DRIVEWAY LOCATIONS WILL ALSO BE

UTILITY INFORMATION:

SUAL CLARITY, EXISTING AND PROPOSE /N ON THESE MAPS OR ON OTHER NFORMATION SHOWN ON THESE MAPS I THE DESIGNS SHOWN ON THESE MAP SUBJECT TO



PROPERTY OWNERS

- DOUGLAS & DONNA SMITH TRUSTEE, DOUGLAS & DONNA SMITH REVOCABLE TRUST
- 20 BROWN FAMILY INVESTMENT HOLDINGS, LLC
- (21) JASON AD KAMERON MOEBES
- (22) PAUL SCOTT & NANCY HILL PRYOR 23 SANDERS, PATRICK W TRUSTEE; SANDERS, CYNTHIA P TRUSTEE

LEGEND

LAKES, RIVER, STREAMS AND PONDS

EXISTING ROADWAY TO BE REMOVED

EXISTING ROADWAY

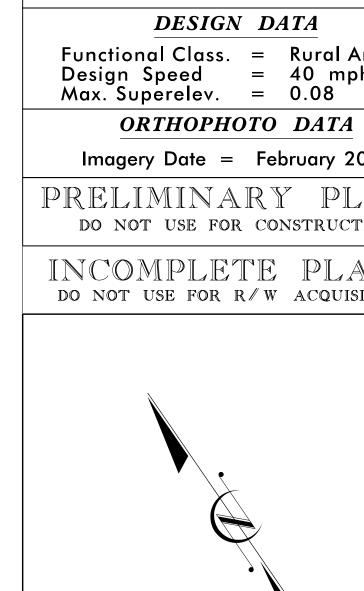
BUILDINGS




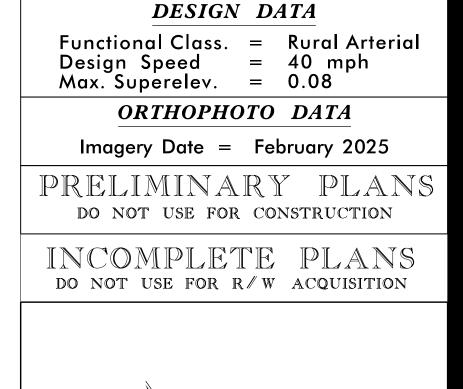













(ENGLISH)



IMPACTS AND DRIVEWAY TIES: LIMITS OF CONSTRUCTION AND THEIR IMPACTS SHOWN ON THIS MEETING MAP ARE BASED ON PRELIMINARY DESIGNS AND GROUND SURVEYS. FINAL DRIVEWAY LOCATIONS WILL ALSO BE DETERMINED DURING FINAL DESIGN USING FINAL SURVEY.

UTILITY INFORMATION:

TO PROVIDE GREATER VISUAL CLARITY, EXISTING AND PROPOSED UTILITIES ARE NOT SHOWN ON THESE MAPS OR ON OTHER DISPLAYS. THE UTILITY INFORMATION SHOWN ON THESE MAPS IS LIMITED TO LOCATIONS OF MAJOR EXISTING AND POTENTIAL UTILITY EASEMENTS. THE DESIGNS SHOWN ON THESE MAPS, INCLUDING UTILITY EASEMENTS, ARE PRELIMINARY AND ARE SUBJECT TO CHANGE.

LEGEND

BUILDINGS LAKES, RIVER, STREAMS AND PONDS EXISTING ROADWAY EXISTING ROADWAY TO BE REMOVED PROPOSED ROADWAY PROPOSED STRUCTURES PROPERTY LINES

