




Brent Spence Bridge Corridor (Looking North from Kentucky)









Brent Spence Bridge Corridor (Looking Northeast from Kentucky – Cable Stayed Option)









Brent Spence Bridge Corridor (Looking Northeast from Kentucky – Cable Stayed Option)









Brent Spence Bridge Corridor (Looking Northeast from Kentucky – Arch Bridge Option)









Brent Spence Bridge Corridor (Looking Northeast from Kentucky – Arch Bridge Option)










Brent Spence Bridge Corridor (Looking Northwest from Kentucky)









Brent Spence Bridge Corridor (Looking Southeast from Ohio – Cable Stayed Option)









Brent Spence Bridge Corridor (Looking Southeast from Ohio – Arch Bridge Option)









Brent Spence Bridge Corridor - Kentucky (Looking Southeast)









Kyles Lane Overpass (Looking South)









Kyles Lane Overpass (Looking South)

















I-71/I-75 Corridor Without Noise Walls – Kentucky (Looking West from Goebel Park Clock Tower)







I-71/I-75 Corridor With Noise Walls – Kentucky (Looking West from Goebel Park Clock Tower)








I-71/I-75 Corridor With Noise Walls – Kentucky (Looking West from Goebel Park Clock Tower)








Crescent Avenue Without Noise Wall - Kentucky (Looking South)










Crescent Avenue With Noise Wall - Kentucky (Looking South)










Crescent Avenue With Noise Wall - Kentucky (Looking South)









Crescent Avenue Without Noise Wall - Kentucky (Looking North)









Crescent Avenue With Noise Wall - Kentucky (Looking North)









Crescent Avenue With Noise Wall - Kentucky (Looking North)









I-71/I-75 With Noise Wall - Kentucky (Looking Northeast Toward Goebel Park)









I-71/I-75 With Noise Wall - Kentucky (Looking Southwest Toward Lewisburg)









I-71/I-75 With Noise Wall - Kentucky (Looking North Near St. Elizabeth Hospital)

















Firefighters Memorial with Potential Future Development (Looking Southwest) - Ohio

























































Ezzard Charles Drive (Looking West) - Ohio Widened Bridge with Greenspace









Ezzard Charles Drive (Looking West) - Ohio Widened Bridge with Greenspace









Ezzard Charles Drive (Looking West) - Ohio Widened Bridge with Potential Development









Ezzard Charles Drive (Looking West) - Ohio Widened Bridge with Potential Development











